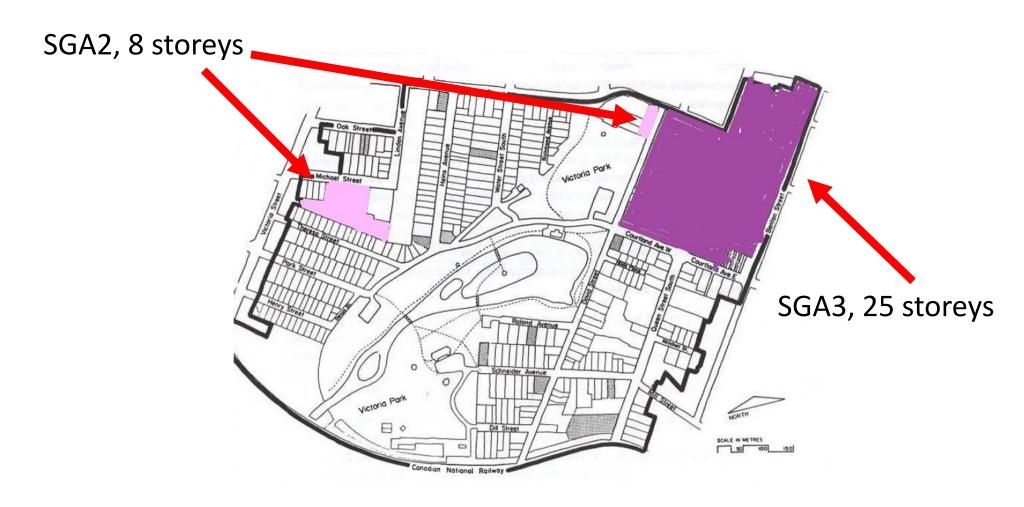
# Presentation to Planning and Strategic Initiatives Committee January 29, 2024



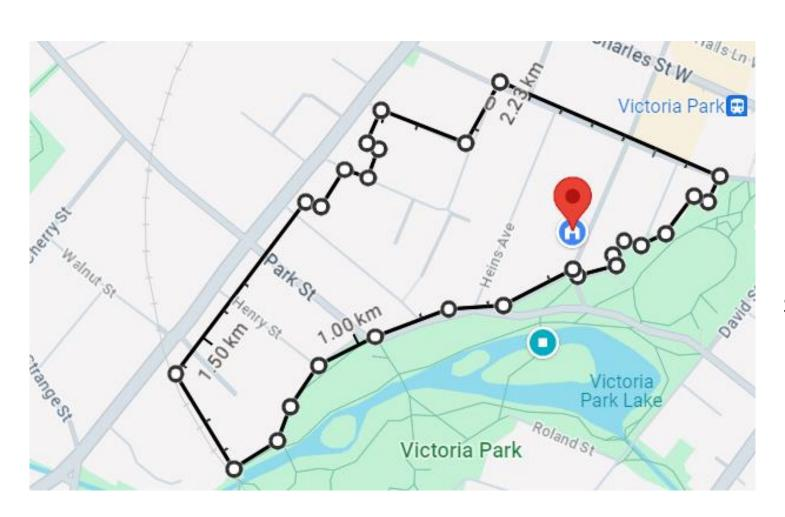
**NORTH WATERLOO REGION** 

## Victoria Park HCD: Proposed Changes



Architectural Conservancy of Ontario North Waterloo Region Branch

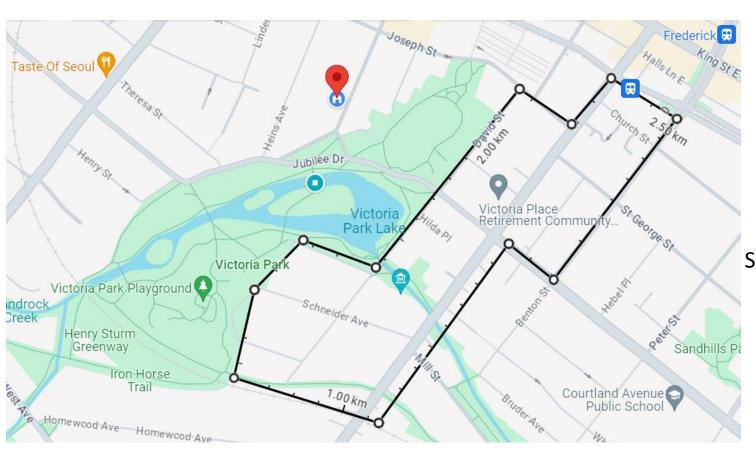
## Western Side of Victoria Park HCD



Total Area: 176,779.79 m<sup>2</sup>

SGA2 Area 12,860.92 m<sup>2</sup>, or 7.3%

### Eastern Side of Victoria Park HCD



Total Area: : 214,523.15 m<sup>2</sup>

SGA3 Area 86,905.25 m<sup>2</sup>, or 40.4%

## Regional Official Plan

G.1 The Region and Area Municipalities will ensure **that** *cultural heritage resources* are *conserved* using the provisions of the Heritage Act, the Planning Act, the Environmental Assessment Act, the Cemeteries Act and the Municipal Act.

## Provincial Acts and Policy Statements

#### **Planning Act**

Under provision 1.2.2 (d) the municipality must consider the conservation of features of significant architectural, cultural, historical, archaeological or scientific interest.

#### **Provincial Policy Statement (2020)**

2.6.1 Significant built heritage resources and significant cultural heritage landscapes shall be conserved.

**Conserved**: means the identification, protection, management and use of built heritage resources, cultural heritage landscapes and archaeological resources in a manner that ensures their cultural heritage value or interest is retained.

#### A Place to Growth: Growth Plan for the Golden Horshoe (2020)

4.2.7 Cultural Heritage Resources 1. Cultural heritage resources will be conserved in order to foster a sense of place and benefit communities, particularly in strategic growth areas.